Somerville Ave Utility and Streetscape Improvements

Public Meeting

Mayor Joseph A. Curtatone Alderman Maryann Heuston Alderman Bob McWatters

Presented by

Jessica Fosbrook, PE, ENV SP, Project Manager, Capital Projects & Planning Brad Rawson, Director of Transportation and Infrastructure, OSPCD Rich Raiche, Director of Engineering, Capital Projects & Planning

May 18th, 2017, Argenziano School Cafeteria



Union Square Neighborhood Plan



Project Need



Project Scope



Integration with Other Projects



Construction Overview



Questions



Union Square Neighborhood Plan



Project Need



Project Scope



Integration with Other Projects



Construction Overview

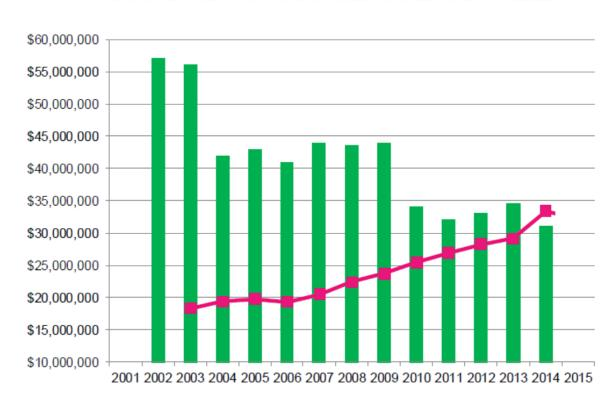


Questions



Fiscal Sustainability Goals

STATE AID VS. COMMERCIAL TAX YIELDS



- Growth in the commercial tax base mitigates increases to residential taxes as state aid decreased.
- Commercial growth also brings jobs.
 There were just over 14% more jobs in Somerville in 2015 than in 2001.
- Commercial growth brings people into the City who patronize local businesses.





Union Square Neighborhood Plan



Project Need



Project Scope



Integration with Other Projects

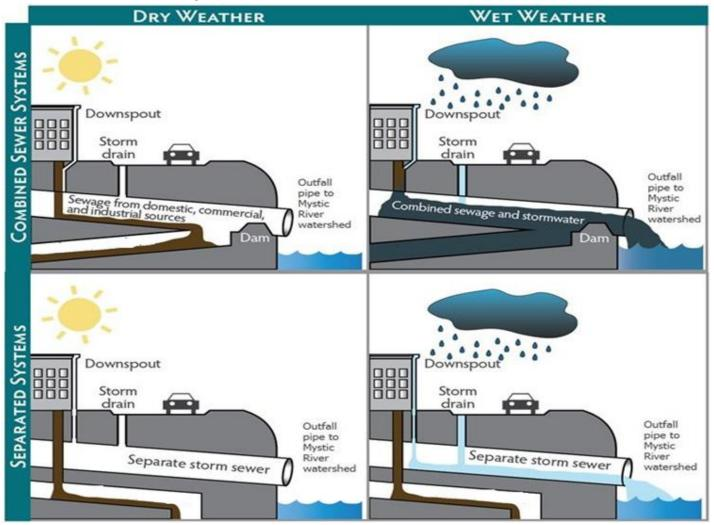


Construction Impacts



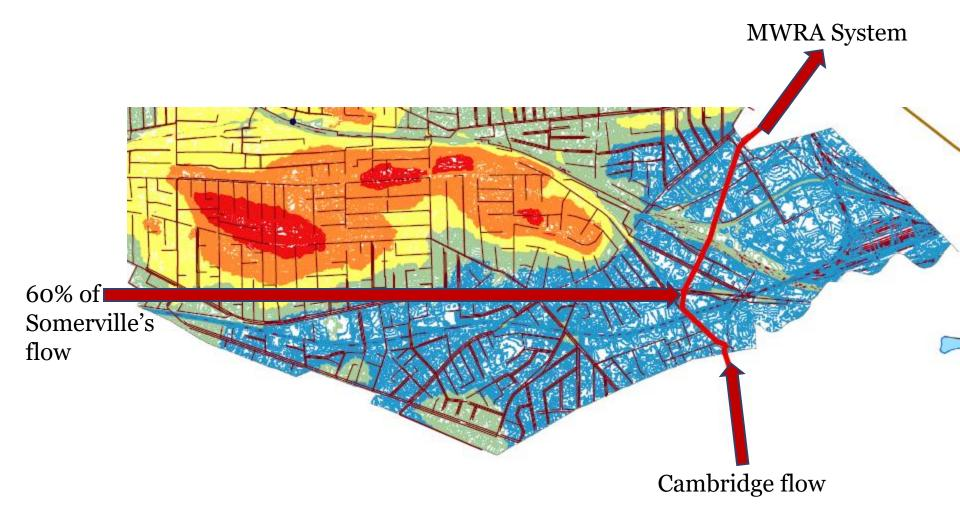
Questions

Storm drains, sanitary sewers and combined systems



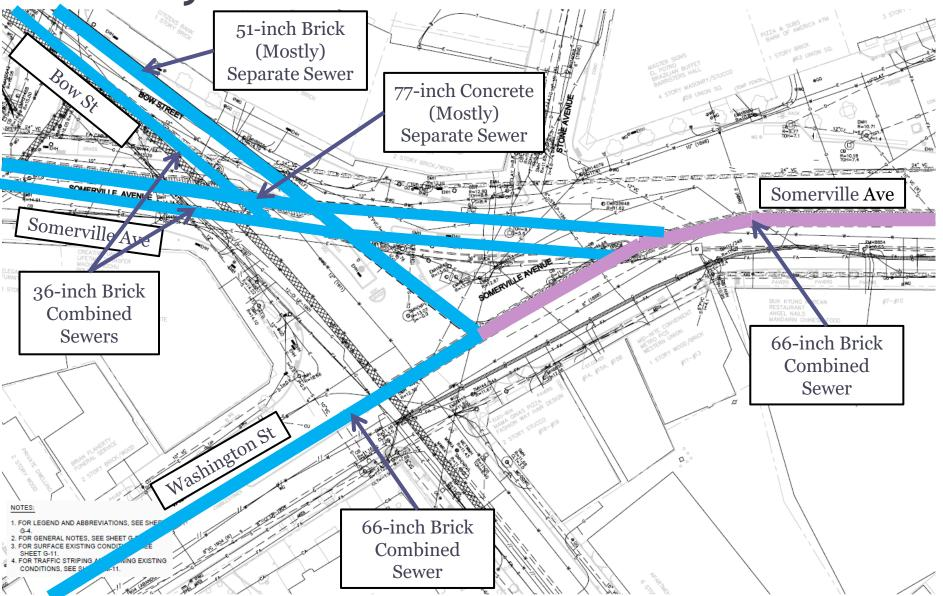
Credit: Toole Design Group

Union Square - 60% of Flows



• Uphill / Up-pipe areas all contribute to flooding

Old System



More Background on Infrastructure Needs

• Infrastructure Needs presentation Board of Aldermen Committee Meeting April 27th, 2017
http://somervillecityma.iqm2.com/Citizens/Detail_Meeting.aspx?ID=2443 (Item 41, Minute 26)





Union Square Neighborhood Plan



Project Need



Project Scope



Integration with Other Projects

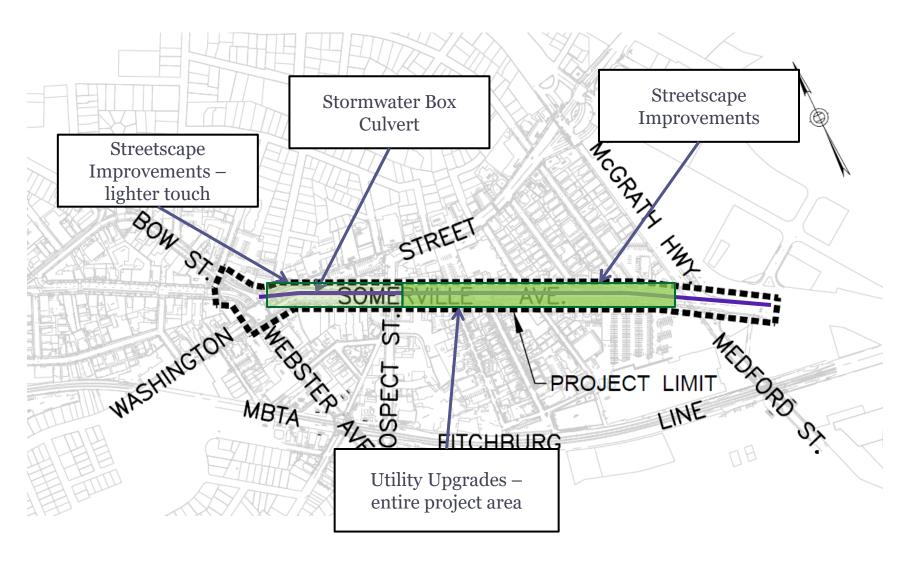


Construction Impacts



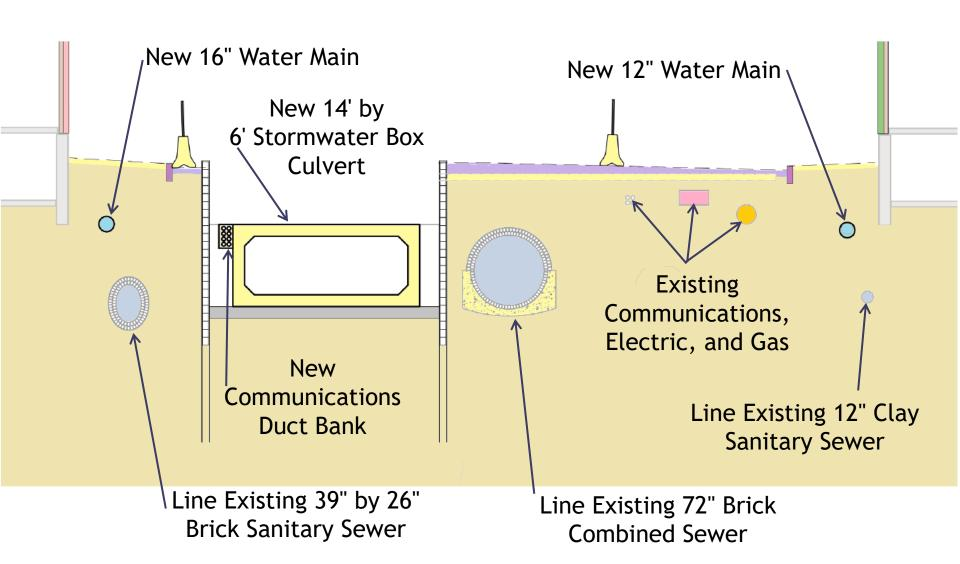
Questions

Project Extents




Utilities

Box Culvert and Utilities - Cross-Section







Streetscape Enhancements

Bicycling for All Ages & All Abilities



Photo Credit: Toole Design Group

Pedestrian and Bicycle Facilities


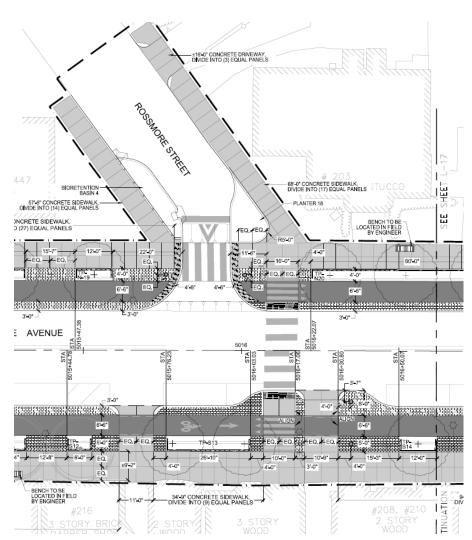


Photo Credit: Google Maps



Stormwater Green Infrastructure

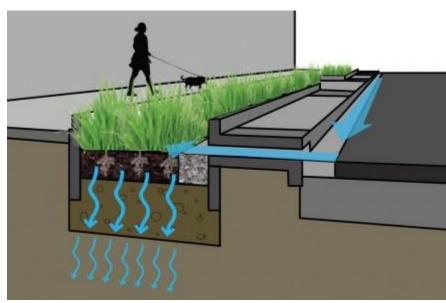


Photo Credit: HOK Product Design

Would capture 25% of runoff from project area average sized storms



Photo Credit: State College PA



Photo Credit: ilustrous.wordpress.com



Photo Credit: HOK Product Design



Photo Credit: Toole Design Group

Porous asphalt, landscaping, and more would add 0.7 acres of permeable space

Enhanced Tree Growth



Photo Credit: DeepRoot

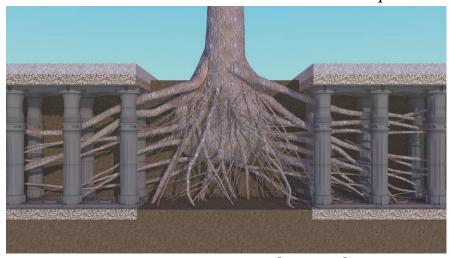


Photo Credit: DeepRoot



Photo Credit: DeepRoot

Curbside Amenities

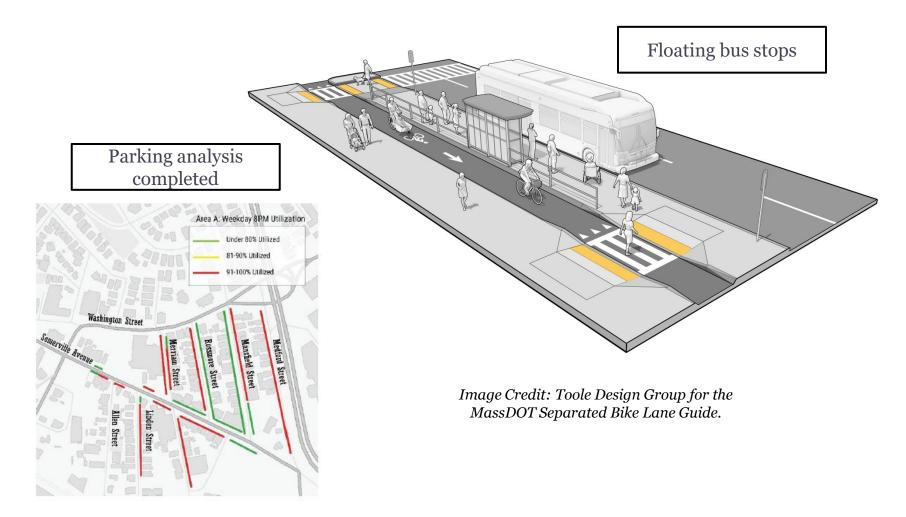
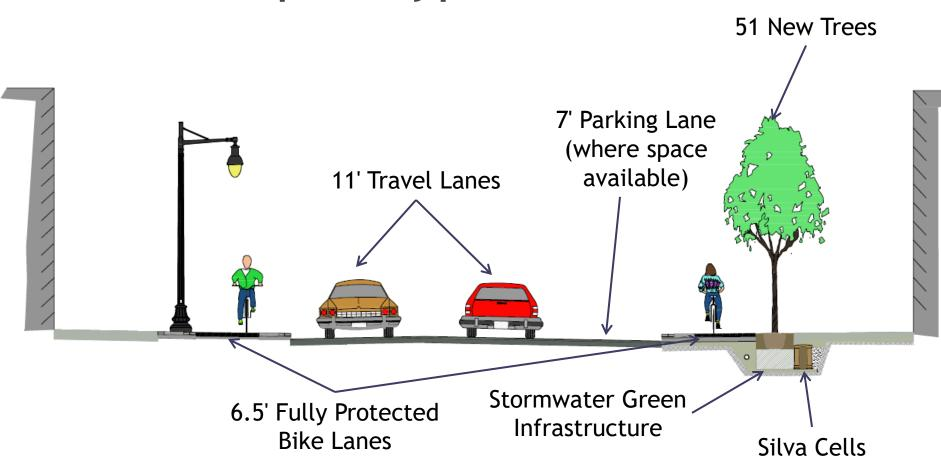


Image Credit: Toole Design Group

Streetscape - Typical Section





Union Square Neighborhood Plan



Project Need



Project Scope



Integration with Other Projects



Construction Overview

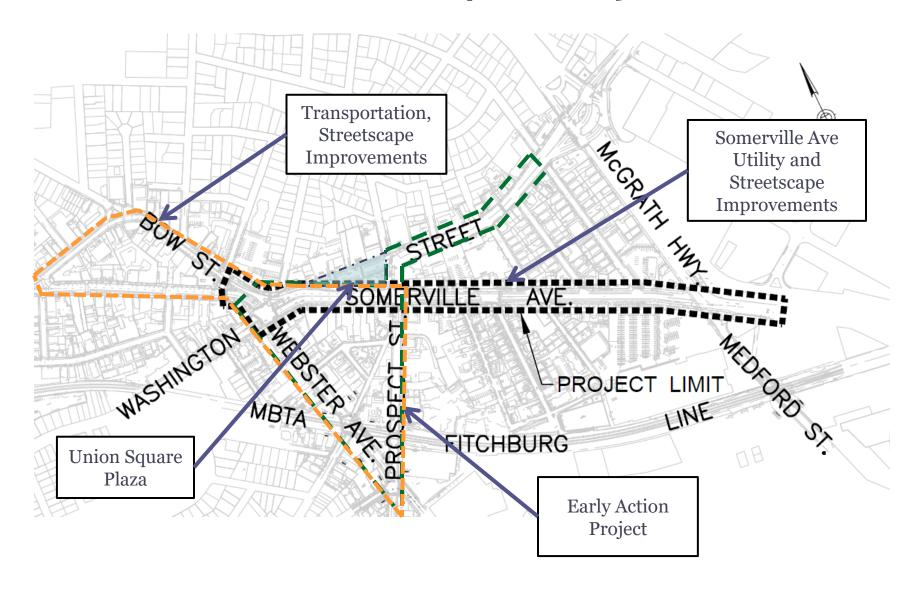


Questions

Related Infrastructure Projects



Related Streetscape Projects





Union Square Neighborhood Plan



Project Need



Project Scope



Integration with Other Projects



Construction Overview



Questions

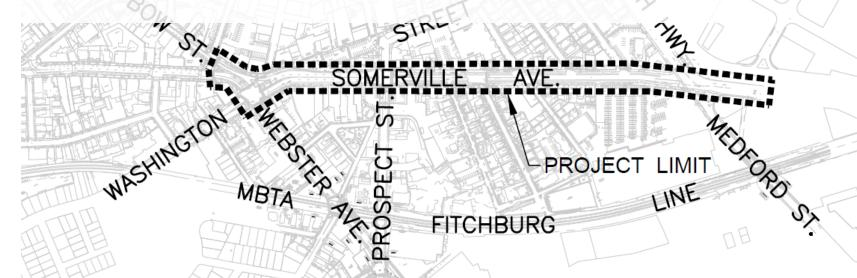
Construction Overview

Estimated construction timeframe:

- 3 full construction seasons (3 years if we start in spring time)
- 100% Design completed, BoA vote anticipated

Estimated construction cost:

- \$50,350,000 (currently working to finalize estimate)
- MassWorks as partner will save the City \$13,000,000



Future Meetings



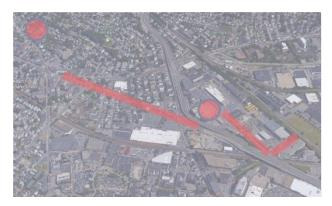
Union Square Neighborhood Plan



Project Need



Project Scope



Integration with Other Projects



Construction Overview



Questions

Questions?

Contact Info:

Jessica Fosbrook, Project Manager – Utilities, Capital Projects & Planning <u>jfosbrook@somervillema.gov</u>

617-625-6600 ext. 5124

Website:

http://www.somervillema.gov/unionsquareinfrastructure